2014 Legislature TPS Report 58175v1

Agency: Commerce, Community and Economic Development

Grants to Municipalities (AS 37.05.315)

Grant Recipient: Wrangell Federal Tax ID: 92-6000144

Project Title: Project Type: Remodel, Reconstruction and Upgrades

Wrangell - Connection to Upper Reservoir

State Funding Requested: \$615,000 House District: 33 / Q

One-Time Need

Brief Project Description:

Wrangell's water system is supplied by two dams and reservoirs. The water treatment plant is only directly connected to the lower and smaller of the two reservoirs. This project would provide a piped connection to the larger, upper reservoir.

Funding Plan:

Total Project Cost: \$615,000
Funding Already Secured: (\$0)
FY2015 State Funding Request: (\$615,000)
Project Deficit: \$0

Funding Details:

The City received funds from DCCED for a bypass line or watertank storage in early 2000's. Funds were used for design, but the majority were used for the Water Tank.

Detailed Project Description and Justification:

Our "Lower Reservoir" is currently where water is drawn from for Wrangell's immediate water supply. When the lower reservoir gets low on water, a drain in the dam for the larger, "Upper Reservoir" is opened and water runs down a natural drainage channel for about 1900 feet to fill the lower reservoir. This process of filling the lower, connected reservoir stirs up sediment in both reservoirs and in the channel between the reservoirs. This causes problems with our water treatment, greatly increases treatment costs, and reduces the capacity of our water treatment plant. In the summer months, when staff most often needs to drain water between the reservoirs, the system has a hard time keeping up with water demand to the community and cannot bear to have reduced treatment capacity. Also, Wrangell's dams are both in need of repair but we cannot perform work as we do not have an alternate water source for the community and if an emergency forced us to drain the lower reservoir, Wrangell would be without water.

A piped connection from the water treatment plant directly to the upper reservoir would allow the treatment plant to start with cleaner water and would increase the treatment capacity of the water treatment plant. This piped "by-pass" connection would also allow Wrangell to operate directly from either reservoir in an emergency or when much needed maintenance needs to be performed on the dams or reservoirs, without disrupting Wrangell's water supply. The upper reservoir connection would allow Wrangell to perform maintenance on our reservoirs and dams and to deal with emergencies while maintaining a continuous supply of water to the community. The drawings are approximately 90% complete, but would need to be finalized, permitting obtained and constructed.

For use by Co-chair Staff Only:

\$615,000
Approved

2014 Legislature TPS Report 58175v1

Pro	iect	Tim	eline:
	1000		UU .

Work would commence upon receipt of funding.

Entity Responsible for the Ongoing Operation and Maintenance of this Project:

City and Borough of Wrangell

Grant Recipient Contact Information:

Name: Jeff Jabusch
Title: Borough Manager
Address: PO Box 531

Wrangell, Alaska 99929

Phone Number: (907)874-2381 Email: findir@wrangell.com

Has this project been through a public review process at the local level and is it a community priority? X Yes No

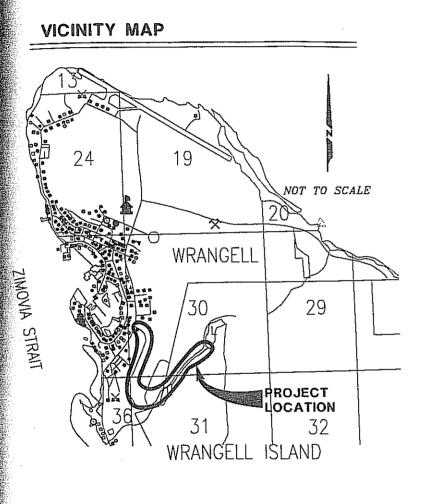
Page 2

For use by Co-chair Staff Only:

Contact Name: Becky Rooney Contact Number: 465-4858

CITY OF WRANGELL

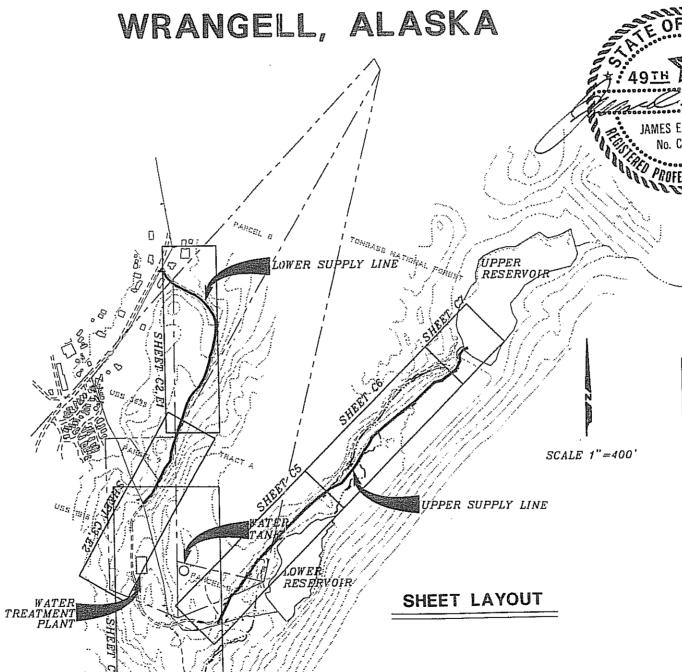
PHASE 1 WATER SYSTEM IMPROVEMENTS



PROJECT DATUM

REVATION CATUM
UPPER MID LOWER DAN SURVEY MARKERS
WERE ASSUMED TO BE THE SAME AS
DOCUMENTED ON THE ADRIA, LIPOCARDHIC
MAP OF WRANGELL RESERVOIRS PREPARED
PER RALL ENGHERMOR, DWC, REVISED NI
1978. (USC & CS TOM, BENCH MARK 6,
1944, ELEV 33.77 - MLLW.)

BASIS OF BEARING BEARING WEEK ASSUMED TO HE THE SAME AS DOCUMENTED ON THE AERUA, TOPOCRAPHIC MAY OF WHANGEL RESERVOIS PHERARED OF RAM ENGINEERING, D.C. (LUNG OF SIGHT BETWEEN ORGAL CENTRETHE MAGE POINT HOMBINENTS FOR FROM STREET ADJUGINT TO LOT NO, 7, ELDCK NO, 6, AND LOT NO, 10, BLOCK NO, 5, WRANGELL TOWNSTE, THE RECORD BEARING IS \$ 51290°C E.)



LEGEND

TO DETAIL 1

SHEET NUMBER ON WHICH DETAIL APPEARS

INDEX TO DRAWINGS

CIVIL DRAWINGS

- C1 VICINITY MAP, INDEX TO DRAWING
- C2 LOWER SUPPLY LINE PLAN & PROFILE
- C3 LOWER SUPPLY LINE PLAN & PROFILE
- C4 TREATMENT PLANT & WATER TANK SITE PLANS
- 5 UPPER SUPPLY LINE PLAN & PROFILE
- C6 UPPER SUPPLY LINE PLAN & PROFILE
- C7 UPPER SUPPLY LINE AT UPPER RESERVOIR DAM
- C8 DETAIL SHEET
- C9 DETAIL SHEET

ELECTRICAL DRAWINGS

- E1 ELECTRICAL PLAN
- E2 ELECTRICAL PLAN
- E3 ELECTRICAL DETAILS

Wilson Engineering
CONSULTING ENGINEERS & SURVEYORS

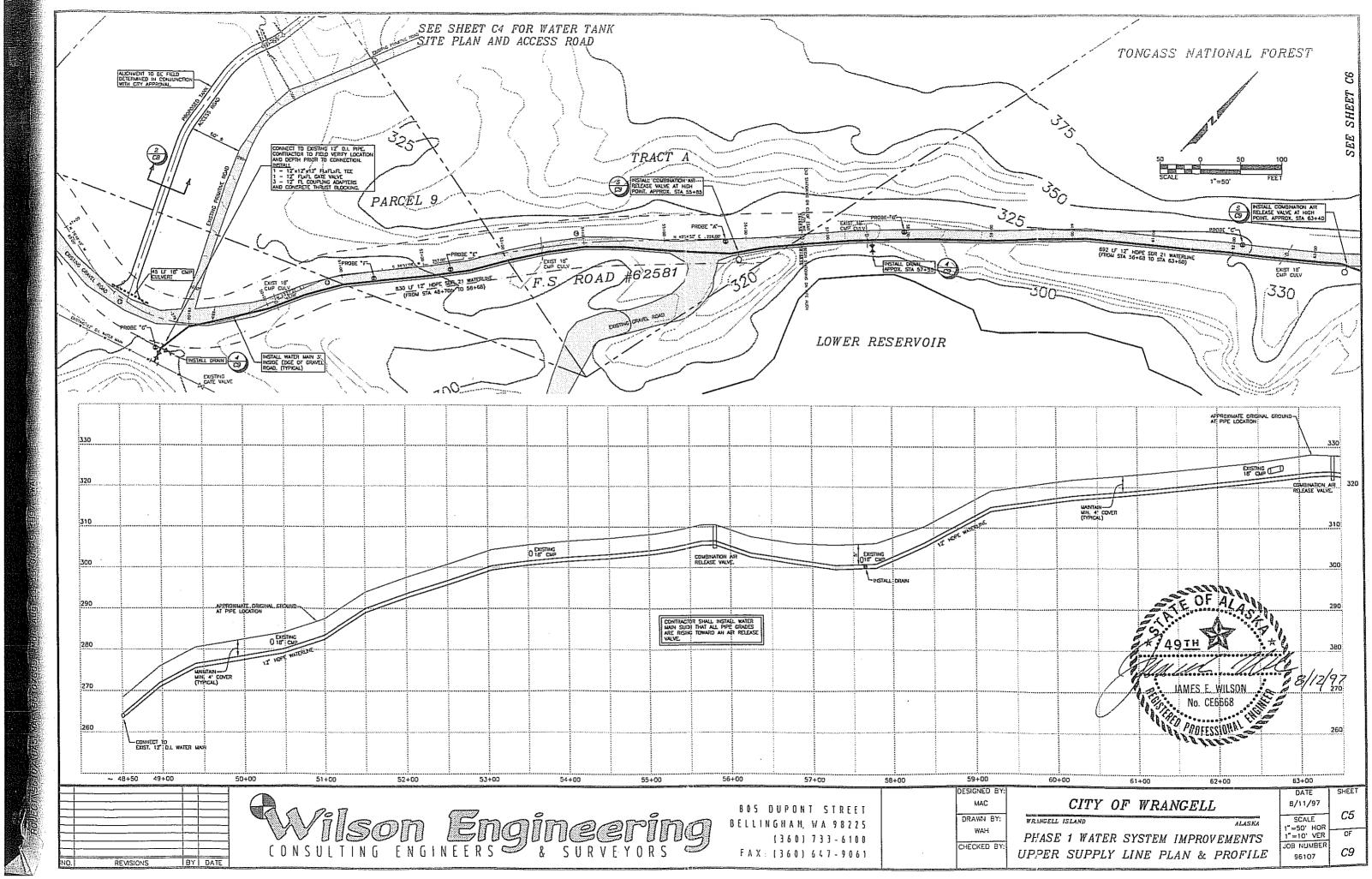
805 DUPONT STREET BELLINGHAM, WA 98225 [360] 733-6100 FAX: (360) 647-9061 DESIGNED BY
MAC
DRAWN BY:
WAH
CHECKED BY

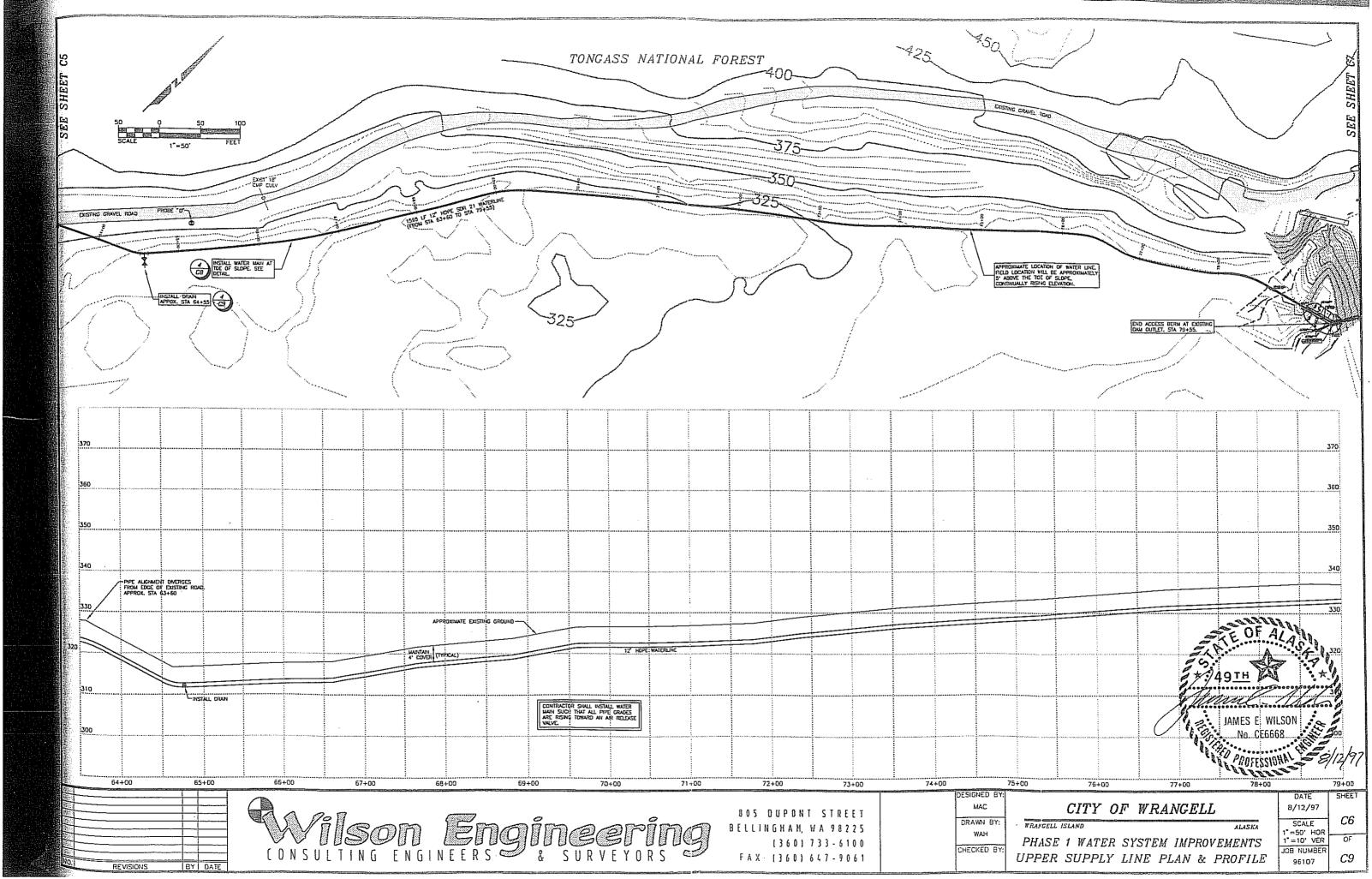
CITY OF WRANGELL

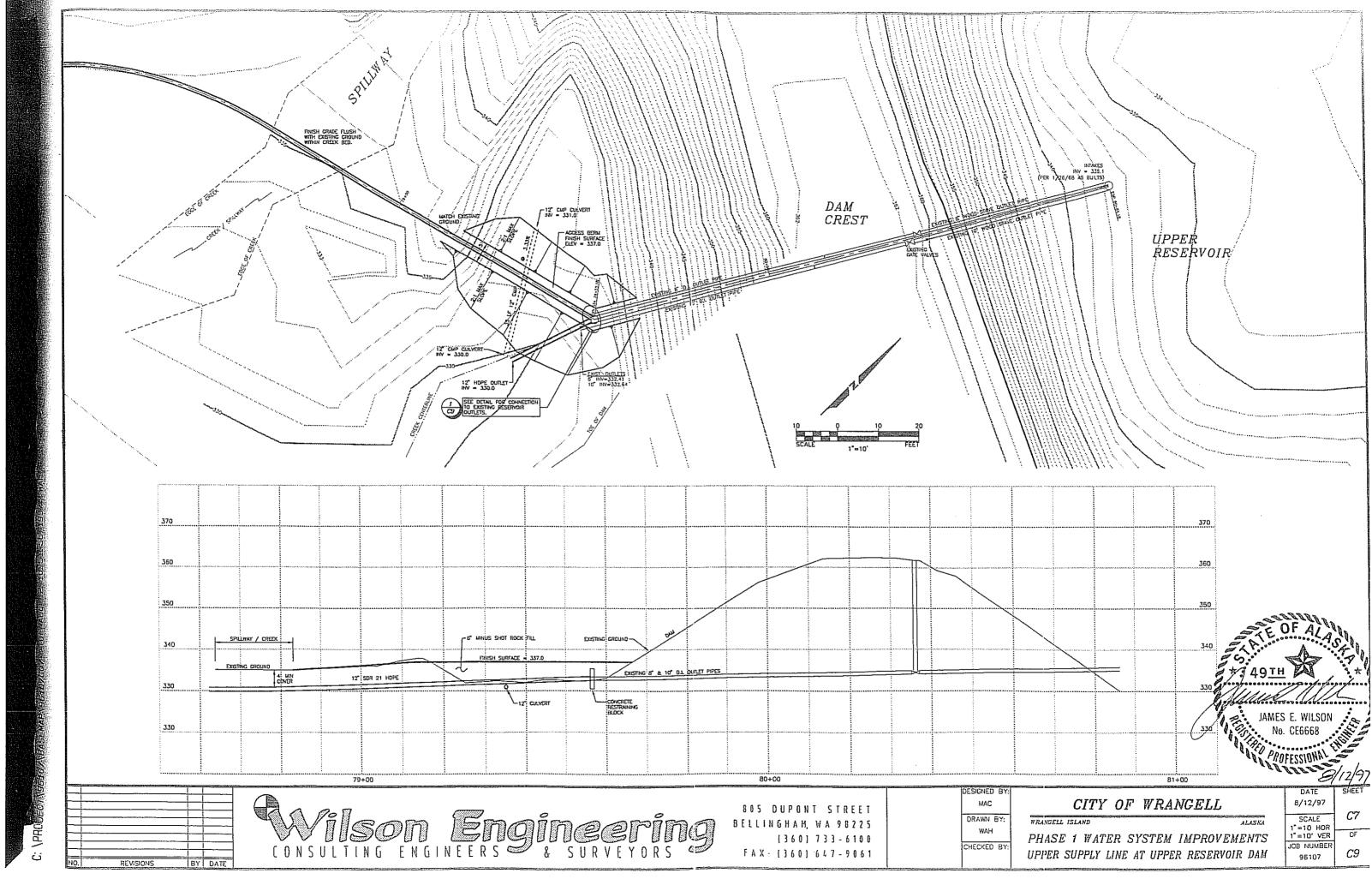
WRANGELL ISLAND
ALASKA
PHASE 1 WATER SYSTEM IMPROVEMENTS

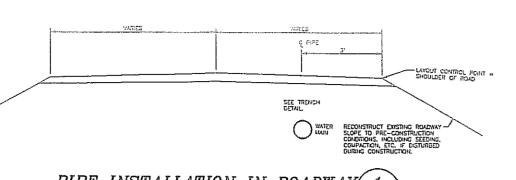
VICINITY MAP, INDEX TO DRAWINGS

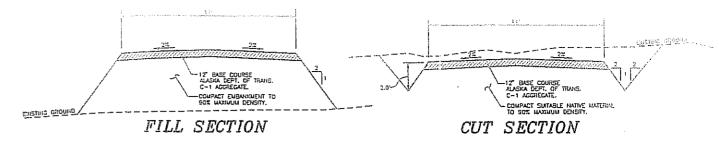
6/6/97 C
SCALE
AS SHOWN OI
JOB NUMBER C



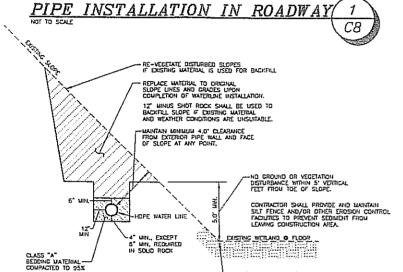




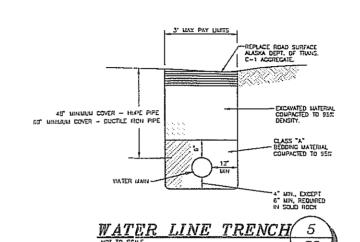


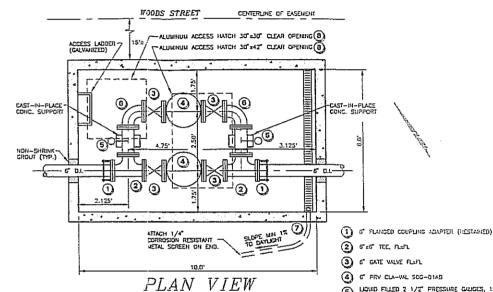


WATER TANK - PROPOSED ACCESS ROAD



-LAYOUT CONTROL POINT = TOE OF EXIST, SLOPE



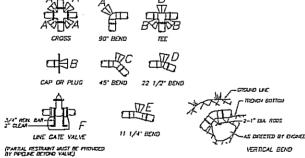


3) 6 GATE VALVE FLIFL (5) UDUID FILLED 2 1/2 PRESSURE GAUGES, 160 PSI WITH 1/4 GAUGE TAP AND BALL VALVE

(5) ಕ್ ಆರ್ ಕಿಟಗಿರಿ, Flaft

(7) DRAIN TRENCH, 2" PVC BRAINLINE TO DAYLIGHT

B) ALUMBUM ACCESS DOOR, SS SPRING LET, WEATHER TIGHT, SELF LATCHING SS SLAM LOCK, H-20 RATED, RECESSED PADLOCK HASP.



PIPE INSTALLATION AT TOE OF SLOPE

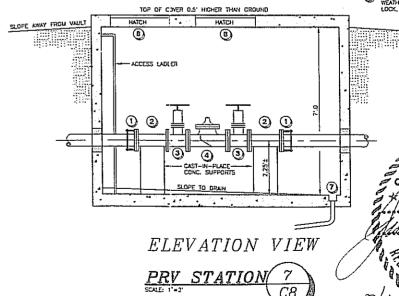
BY DATE

REVISIONS

- SQUARE FEET OF CONCRETE THRUST BLOCK AREA IS BASED ON 200 P.S.L. INTERNAL PRESSURE. A SQL SAFE BEARING OF JOOG POUNDS PER SQUARE FOOT AND A FACTOR OF SAFETY OF 1.5.
- 3. CONCRETE BLOCKING SHALL BE CAST IN PLACE AND HAVE A MINIMUM OF 1/4 SQUARE FOOT BEARING AGAINST THE FITTING.
- THE CONTRACTOR SHALL INSTALL BLOCKING WHICH IS ADEQUATE TO WITHSTAND FULL TEST PRESSURE AS RELL AS TO CONTINUOUSLY WITHSTAND OPERATING PRESSURE UNDER ALL CONDITIONS OF SERVICE.
- 6. CONTRACTOR WAY USE RESTRAINED JOINTS AS APPROVED BY THE CITY AS AN ALTERNATIVE TO THRUST BLOCKING.

THRUST BLOCK TABLE						
MIN. BEARING AREA AGAINST UNDISTURBED SOIL SOUARE FEET						
PIPE SIZE	A	8	с	D	ε	F
4"	2	2	2	2	2	NONE
6-	4	3	2	2	2	NONE
8"	7	5	4	2	2	3
10-	11	8	6	3	2	4
12*	16	12	9	5	Į	5
22	15	16	12	5	J	9
29	20	20	16	8	4	13

THRUST	BLOCK	SCHEDULE	6	`
NOT TO SCALE			C8	



10 1 Pell	0
Wilson Engineer	
CONSULTING FNGINFERS & SURVEYO	0 0 000

805 DUPONT STREET BELLINGHAM, WA 90225 [360] 733-6100

FAX: (360) 647-9061

MAC DRAWN BY: CHECKED BY:

DESIGNED B

CITY OF WRANGELL

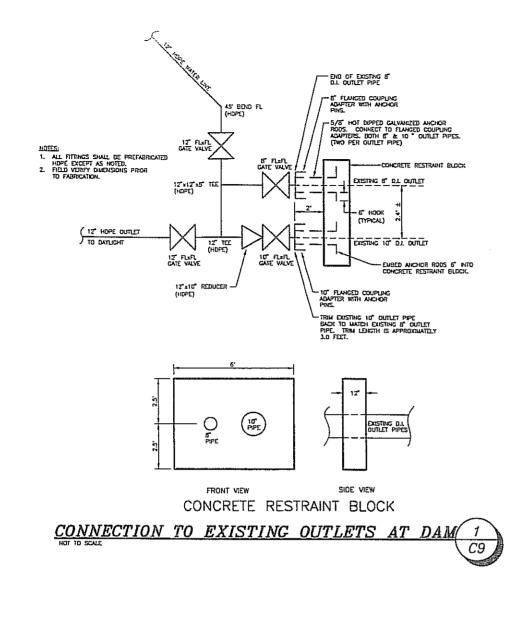
SCALE AS NOTED PHASE 1 WATER SYSTEM IMPROVEMENTS JOB NUMBER DETAIL SHEET

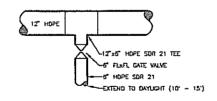
96107


PROFESSIONAL

DATE

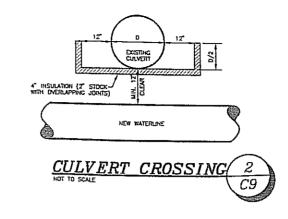
3/12/97

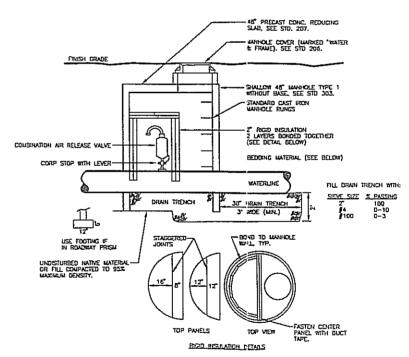






REVISIONS





COMBINATION AIR RELEASE VALVE

Wilson Engineering Consulting Engineers & Surveyors

805 DUPONT STREET BELLINGHAM. WA 98225 1360) 733-6100 FAX - {360} 647 - 9061

MAC DRAWN BY: WAH CHECKED BY CITY OF WRANGELL

DETAIL SHEET

PHASE 1 WATER SYSTEM IMPROVEMENTS

6/23/97 С9 5CALE AS NOTED JOB NUMBER

DATE

96107

Reservoir Bypass and Safety Repairs Project 2013

Funding		Project Cost	
		Design & Permitting(10%) Project Management(5%)	\$53,417.50 \$26,708.75
i I	Water Dept. Reserves	Construction	\$534,175.00
\$0	Total Funding	Total	\$614,301.25

Estimated Construction Costs

		Bid Item	Quantity	Unit	Unit Price	Total
BASE BID			•			
	1	Mobilization(10%)	1	LS	\$24,000.00	\$24,000.00
	2	Clearing/Grubbing	1	LS	\$25,000.00	\$25,000.00
	3	12" Water Line	1,700	LF	\$118.00	\$200,600.00
	4	Connection at Upper Reservoir	1	LS	\$75,000.00	\$75,000.00
	5	12" Gate Valve	4	Each	\$4,800.00	\$19,200.00
	6	10" Gate Valve	1	Each	\$3,800.00	\$3,800.00
	7	8" Gate Valve	1	Each	\$2,900.00	\$2,900.00
	8	Lower Reservoir Outlet Repairs	1	LS	\$92,000.00	\$92,000.00
	9	Upper Reservoir Catwalk	1	LS	\$22,000.00	\$22,000.00
		Subtotal				\$464,500.00
		Contingencies @ 15%				\$69,675.00
		Construction TOTAL				\$534,175.00